

REQUEST FOR PROPOSALS – September 8, 2022

Hazardous Tree Assessment Brookwood Point and Otsego Land Trust Public Trails

Response Date: September 22, 2022

Otsego Land Trust, Inc., a nonprofit conservation organization, invites qualified bidders with professional arborist training and experience to submit bids for completion of a hazardous tree assessment at Brookwood Point Conservation Area (Town of Otsego) and five other properties with public trails in Otsego County.

Background

Otsego Land Trust has allocated funding to conduct an assessment of hazardous trees along the trails, parking areas, and structures on its six public properties. Separate funding is earmarked for the removal or pruning of hazardous trees subsequent to the assessment.

Scope of Work

The Scope of Work includes the following key tasks, recognizing that the scope and schedule of work may be modified based on weather conditions.

- 1. <u>Base Bid:</u> Hazardous Tree Assessment: Brookwood Point Conservation Area, Existing Trails (0.16 miles), Garden and Structure Area (2.7 acres), and Driveway (0.28 miles) (See Appendix A: Brookwood Point Tree Assessment Area Map)
- 2. Add Alternate 1: Hazardous Tree Assessment: Brookwood Point Conservation Area, Proposed Trail (0.40 miles). (See Appendix A: Brookwood Point Tree Assessment Area Map)
- 3. <u>Add Alternate 2:</u> Hazardous Tree Assessment at five (5) additional properties comprising a total of approx. 4.52 miles of trails (See Appendix B: Otsego Land Trust Property Maps)

Due to the presence of nesting bald eagles at Brookwood Point, tree assessment at that property will take precedence over the other properties in the project schedule.

Project Locations

- Brookwood Point Conservation Area (22.02 acres): 6000 St. Hwy. 80, Cooperstown/ Town of Otsego / Otsego County (TM#: 99.00-1-32.01)
- Compton Bridge Conservation Area (2.98 acres): 184 County Highway 11C, Cooperstown/ Town of Middlefield, Otsego County (TM#: 146.00-3-13.00)
- Lordsland Preserve (79.07 acres): 512 Gage Road, Town of Roseboom & 277 Doc Ahlers Road, Town of Roseboom/ Otsego County (TM #: 88.00-1-17.00)
- Parslow Road Conservation Area (87.35 acres): 127 Parslow Road, Hartwick/ Town of Otsego/ Otsego County (TM#: 97.00-1-3.01)
- **Fetterley Forest Conservation Area (103 acres):** 302 Roses Hill, Richfield Springs/ Town of Springfield/ Otsego County (TM#: 39.00-3-3.00)
- Deowongo Island Conservation Area (6.15 acres): 1 Deowongo Island, Richfield Springs/ Town of Richfield/Town of Springfield, Otsego County (TM#: 38.00-1-20.00 & 38.16-1-1.00) N.B. NOTE: Deowongo Island is only accessible by boat.

Methodology

Data Collection

• Conduct a Visual Tree Assessment (VTA) field inspection, walking each property with an Otsego Land Trust representative

- Verify high risk target zones (trails, walkways, parking areas, structures) with Otsego Land Trust representative
- Identify and mark trees with moderate to high hazard potential (within high-risk target zones)
- Record GPS locations of trees (Otsego Land Trust rep will assist with GPS recording)

Reports

- Utilize Tree Inventory Spreadsheet EXCEL document (sample attached). Data to include:
 - Numeric Identification
 - Species
 - o Diameter at breast height (DBH) with focus on trees with minimum 8" DBH
 - Height
 - Location
 - Hazard Rating System
 - Recommended Action
- Submit draft reports for review by Otsego Land Trust
- Submit final reports by the project deadline

Project Schedule

- September 22, 2022- Electronic bid submission due by noon.
- September 28 Award Notification
- October 4 Contract Execution, Project Kick-Off Meeting, Notice to Proceed
- Date TBD: Visual Tree Assessment at Brookwood Point Conservation Area
- October 14, 2022- Complete Base Bid Assessment for Brookwood Point (South Side).
- December 15, 2022- Complete Add Alternate 1 and Add Alternate 2 Assessments

Deliverables

- Completed Tree Inventory Spreadsheet(s) for each property
- Supporting photos and field notes from field inspections

Draft and final deliverables must be submitted in digital format to:

Anne Wilfer, Public Lands Manager anne@otsegolandtrust.org

Proposal Requirements

Proposals must be received by e-mail as PDF documents no later than **noon on Thursday**, **September 22**, **2022**.

All bids must include:

- Resume, firm description, and credentials demonstrating professional arborist qualifications and any certifications related to the proposed work
- Copy of the bidder's insurance certificate showing liability coverage of at least \$1,000,000.
- Bid Submission Worksheet (attached)
- Client list and professional references

Qualifications and Proposal Review:

Otsego Land Trust is seeking the lowest qualified bid to accommodate the proposed scope and schedule.

Submissions will be evaluated for:

- 1. Professional qualifications and experience
- 2. Compliance with the proposed scope and schedule

3. Fee proposal

Otsego Land Trust, Inc. reserves the right to conduct background checks, interview bidders by phone or in person, negotiate any portion of the proposal, or reject any or all submissions.

In awarding contracts, Otsego Land Trust, Inc. does not discriminate by reason of race, creed, color, disability, sex, or national origin.

This Otsego Land Trust project is supported with funding from the New York State Conservation Partnership Program (NYSCPP) and New York's Environmental Protection Fund. The NRSCPP is administered by the Land Trust Alliance, in coordination with the New York State Department of Environmental Conservation.

Please direct questions and bid submittals to:

Anne Wilfer, Public Lands Manager Otsego Land Trust, Inc. 101 Main Street Cooperstown, NY 13326 607-547-2366 (ext. 105) anne@otsegolandtrust.org

Otsego Land Trust Bid Worksheet

Name of Bidder & Company:		
Phone Number:		<u> </u>
Email Address:		_
Scope of Work	Bid Amount	Notes
Base Bid: Brookwood Point		
 Driveway (0.28 miles); Garden 		
& Structure Area (2.7 acres);		
Parking Areas; and Existing		
Trail (0.16 miles)		
Add Alternate 1: Brookwood Point		
(Proposed trail 0.40 miles)		
Add Alternate 2: OLT Properties:		
 Compton Bridge: 0.16 miles of 		
trails and two parking areas		
• Lordsland Preserve: 1.36 miles		
of trails and two parking areas		
 Parslow Road: 1.25 miles of 		
trail and one parking area		
 Fetterley Forest: 1.25 miles of 		
trails and one parking area		
 Deowongo Island: 0.50 miles 		
of trail (accessible by boat		
only)		
TOTAL BID:		
Name and contact information for at leas	et two references	
maine and contact information for at leas	ot two references.	
1		
2		

Please include:

• Resume and/or list of credentials

Otsego Land Trust HAZARDOUS TREE EVALUATION FORM

Inspected by:_

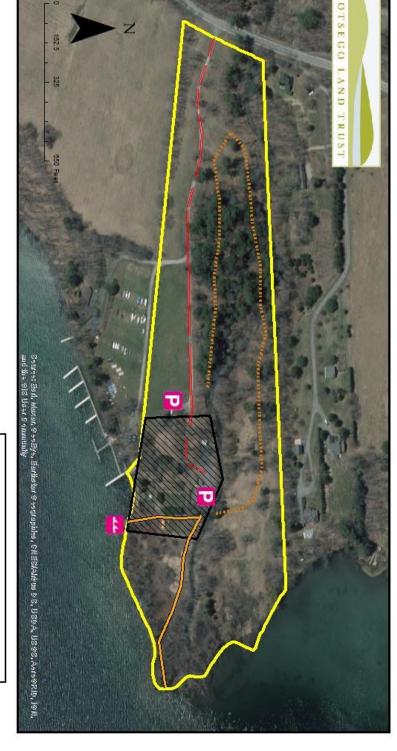
Site:_

	(Each column represents one tree)
ree #	
species (use initials, provide key selow)	
JBH (inches)	
Height (feet)	
Dead Tree, Top or Branches Score 4 if Tree is Dead)	
Hazard Rating (3=high importance; 2=moderate)	
Recommended Action (R=remove; o=prune; M=Monitor)	
Action Completed	
Votes:	
Free Legend:	
	Name

BROOKWOOD POINT Hazardous Tree Assessment Map

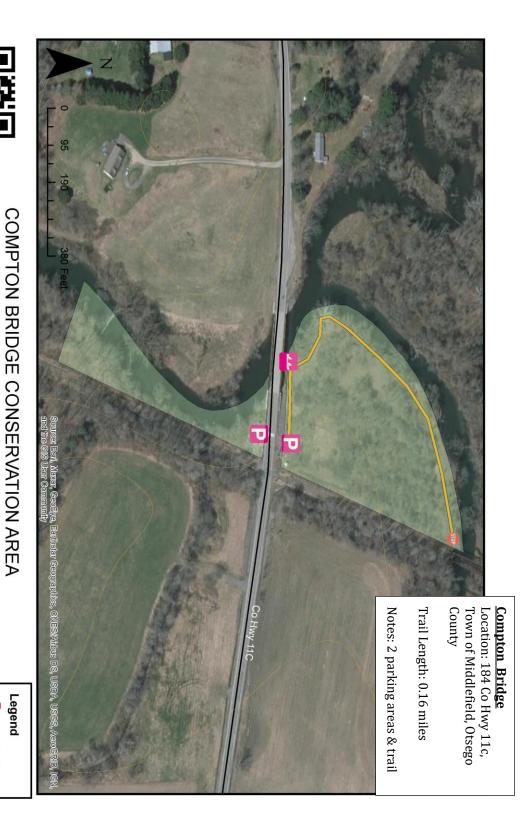
6000 State Highway 80, Cooperstown
Town of Otsego, Otsego County

Conservation Area Owned by Otsego Land Trust
www.otsegolandtrust.org



Legend Existing Trail (0.16 miles) Existing Trail (0.28 miles) Proposed Trail (Add Alternative 1) (0.40 miles) Parking Area Canoe Launch

APPENDIX B: Otsego Land Trust Property Maps



Conservation Area Owned by Otsego Land Trust www.otsegolandtrust.org

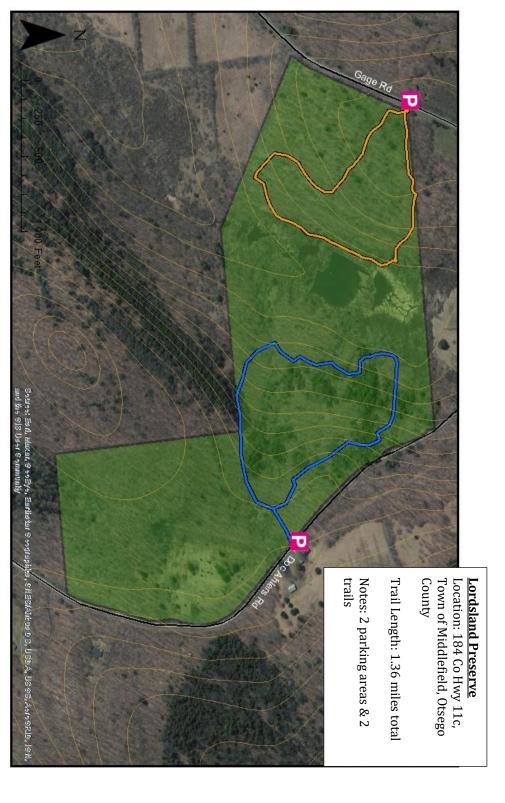
184 County Highway 11C, Cooperstown Town of Middlefield, Otsego County

End of Trail
Canoe Launch

Parking Area
Trail (0.16 miles)

Trail Map

9 of 13





LORDSLAND PRESERVE Trail Map

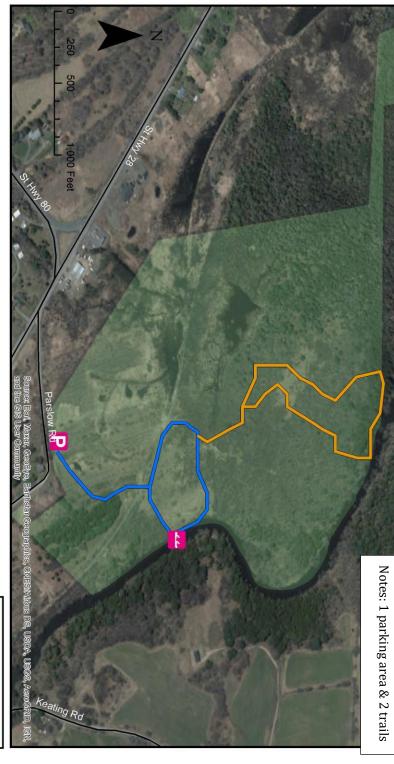
Legend

Doc Ahlers Rd Trail (Blue Trail) (0.75 miles)
 Gage Rd Trail (Orange Trail) (0.61 miles)

Lordsland Preserve

512 Gage Road, Town of Roseboom 277 Doc Ahlers Road, Town of Roseboom

Conservation Area Owned by Otsego Land Trust www.otsegolandtrust.org



PARSLOW ROAD CONSERVATION AREA

Legend

Parslow Blue Trail (0.55 miles) Parslow Orange Trail (0.70 Miles) Parslow Canoe Access

P Parslow Parking Area

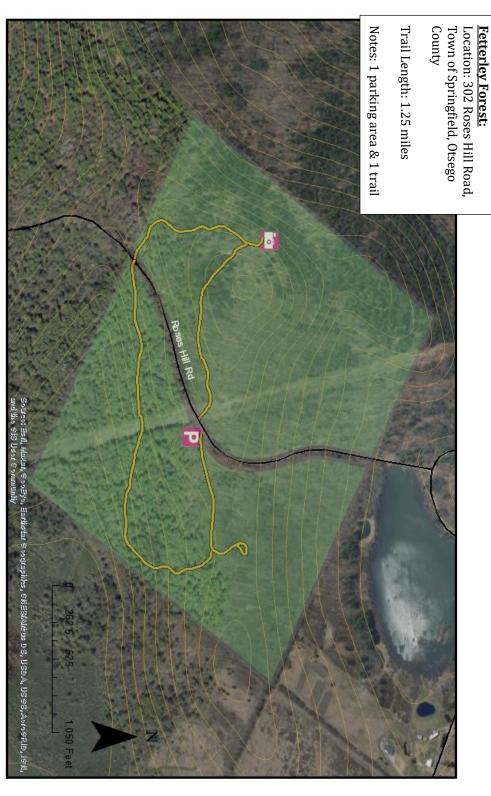
Trail Map

Conservation Area Owned by Otsego Land Trust www.otsegolandtrust.org

127 Parslow Road, Hartwick Town of Otsego, Otsego County

Parslow Road:
Location: 127 Parslow Road,
Hartwick; Town of Otsego,
Otsego County

Trail Length: 1.25 miles' total





FETTERLEY FOREST CONSERVATION AREA Trail Map

302 Roses Hill Road Town of Springfield, Otsego County

Conservation Area Owned by Otsego Land Trust www.otsegolandtrust.org





DEOWONGO ISLAND CONSERVATION AREA Trail Map

1 Deowongo Island, Canadarago Lake Town of Richfield & Town of Otsego

Conservation Area Owned by Otsego Land Trust www.otsegolandtrust.org

